

EUSAIR FACILITY PMNT











EUSAIR TSG2 (TRANSPORT) AND TSG4 (TOURISM) BACK-TO-BACK WITH EUSDR PA3

CYCLING TOURISM AND CULTURAL ROUTES WORKSHOP

SHKODRA CYCLING CITY, AN OPPORTUNITY FOR SUSTAINABLE TOURISM DEVELOPMENT IN ALBANIA



EUSAIR FACILITY PMNT





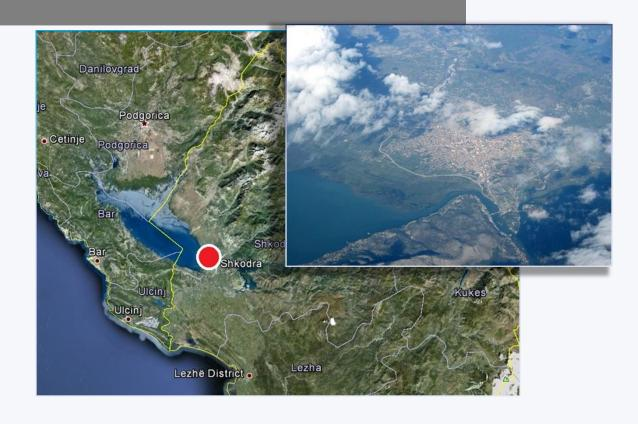






Short Introduction

- northern Albanian city
- favorable position
- flat and compact
- 114.000 inhabitants
- Mediterranean



















Shkodra view from the castle







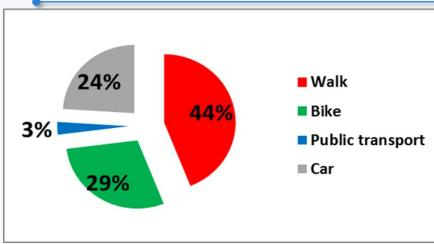












Household travel survey (500 households, 2011)
School and Company travel surveys



















Cycling tradition



The first bicycles in 1907

....cyclism, as sport in 1920...

















Cycling is still mainstream travel mode within the city and in the flat areas of Shkodra



















































EUSAIR FACILITY PINT



ECF (European Cyclist Federation)







DANUBE REGION strategy













Gjatësia Shkodër

Pikë fillimi

Rruga

Gjatësia

Pikë fillimi

Vendet

Pikë mbarimi

përshkuese

Pikë mbarimi

Shkodër, Lezhë, Tiranë, Durrës, Fier, Vlorë, Saranda Qytetet përshkuese

EuroVelo 8

5,888km

Qipro

Càdiz

Kadith, Spanjë

Shqipëri, Greqi, Qipro

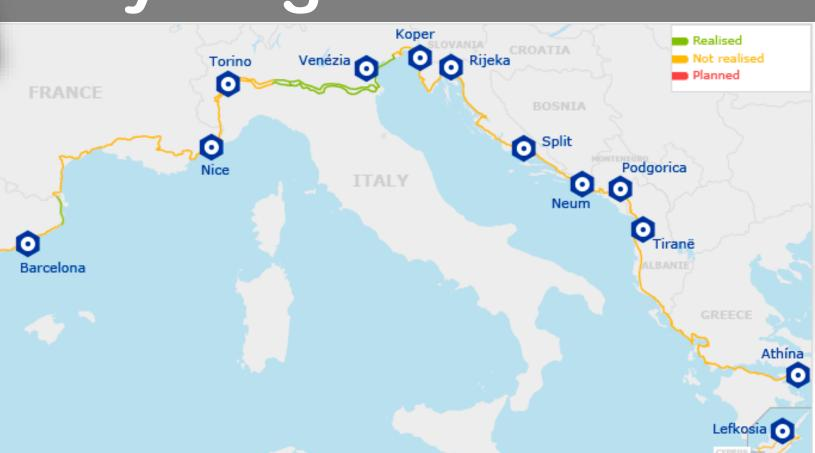
Rruga Mesdhetare

Spanjë, Francë, Itali, Slloveni, Kroaci,

Bosnje dhe Hercegovinë, Mali Zi,

3,659 milje

Cycling tourism





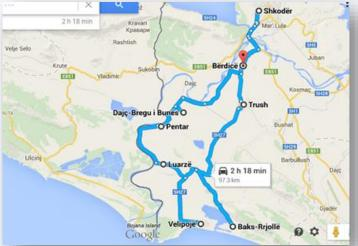


EUSAIR FACILITY PINT



1 216 km | 3 days e 3 nights

AROUND SHKODRA LAKESHKODRA – PODGORICA – SHKODRA







454 km | 6 days and 5 nights

THROUGH SOUTH ALBANIA

TIRANA - FIER - VLORA - SARANDA

85 km 3 days and 2 nights

ALONG WATERS OF BUNA RIVER, TOWARD ADRIATIC SEA

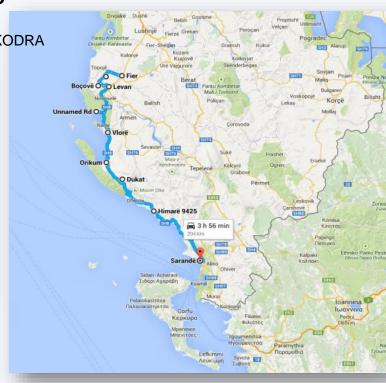
SHKODRA – DAJÇ B/B – VELIPOJA - BAKS RRJOLL - SHKODRA



1 day, 6 hours trip

MOUNT DAJTI BIKE AND HIKE

TIRANA - DAJT - TIRANA







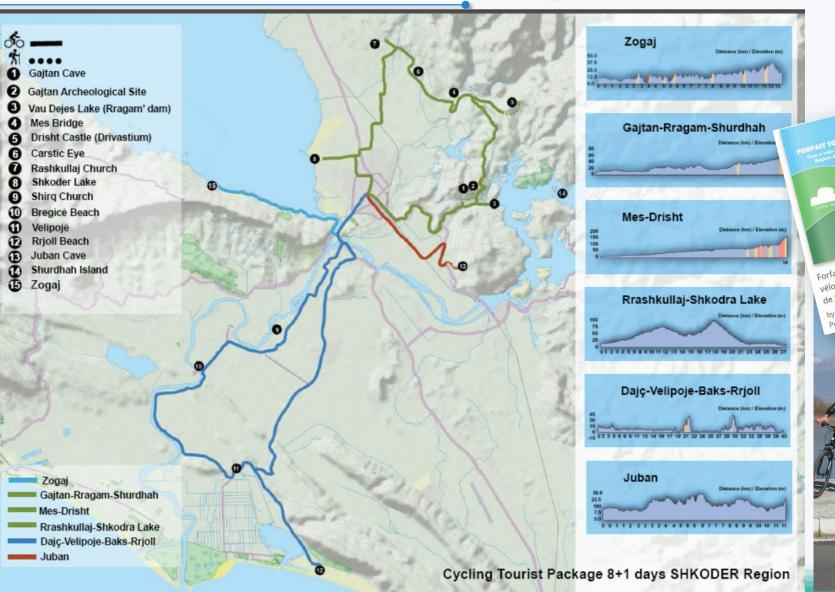




































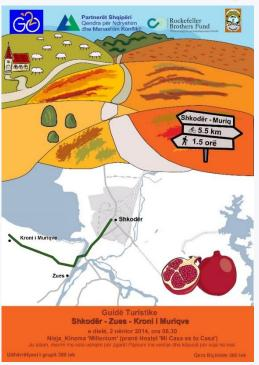


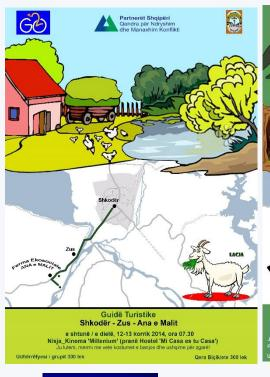


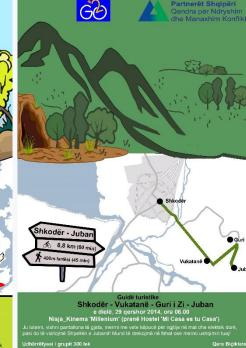


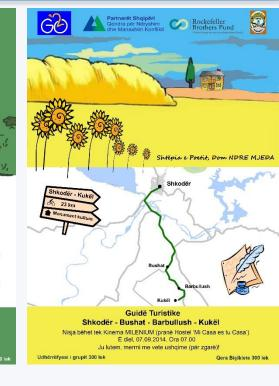














https://www.facebook.com/pages/GO2/441072575963389 https://issuu.com/go2albania

www.go2albania.org